Please note that this document is broken into two parts for convenience. For further map information on Western Port, please refer to the Western Port link.

Port Management (Local Ports) Regulations 2015

Port Management Act 1995 (Vic.)

Setting aside areas in the Local Ports of Port Phillip and Western Port

The *Port Management* (Local Ports) *Regulations 2015* have been made under Section 98 of the *Port Management Act 1995* (Vic.).

The *Port Management (Local Ports) Regulations 2015,* regulation 12, enable a Port Manager of a local port to make a determination to set aside an area where: *berthing, mooring or anchoring is permitted.* Regulation 14 provides that the Port Manager may specify certain conditions for the use of the areas under each determination.

Under Section 44C of the *Port Management Act 1995* (Vic.), the Board of Parks Victoria has delegated this power to Regional Directors of Parks Victoria in an instrument of delegation dated 18 December 2018.

I, Jo Richards, Regional Director Melbourne Marine and Maritime of Parks Victoria, determine under the *Port Management* (Local Ports) *Regulations 2015* that the areas indicated in the attached table and maps are set aside for the purposes specified or for the prohibition or restriction of access for the purposes specified, at the times or periods, and in accordance with the conditions, as indicated.

This determination replaces all previous set-aside determinations for the same purpose, and is in force until amended or revoked. All previous set aside conditions pertaining to these matters are revoked.

This determination applies from the date of signing.

Signed at KNOXFIELD

by

Nome Jo Richards Title Regional Director, Melbourne Marine and Maritime, Parks Victoria

Areas Set Aside in Port Phillip and Western Port

Regu	llation(s)	Details of set aside				
		Purpose of set aside determination	Area set aside	Specified conditions		
				Times or period	Other conditions	
12	A port manager may make a determination to set aside an area in a local port in which the mooring, berthing or anchoring of a vessel is: (a) permitted; or (b) prohibited; or (c) restricted.	To define areas under regulation 12 to be Permit-only mooring within Port Phillip and Western Port. Permit-only mooring area means an area subject to a set aside determination which allows a vessel to be moored in that area by a person who holds a permit issued under regulation 17 in relation to mooring a vessel	The area(s) shown in the attached maps as highlighted and described in the tables for the purposes of permit-only, authorised moorings	These set-asides apply at all times. Only permit holders may moor in permit-only areas as specified in the permit	No other conditions	

Mooring Grounds within the Local Port of Port Phillip			
Mooring Ground Name	Area of Mooring Ground Set-Aside		
Queenscliff Ferry	A small set-aside in the Queenscliff area of Port Phillip Bay, to the north-east of Queenscliff Harbour opposite the Queenscliff-Sorrento Ferry terminal on the north side of the creek adjacent to the rock wall, and then approximately 270 metres offshore		
Queenscliff West	A small set-aside In the Queenscliff area within Swan Bay, to the west of the Main Road bridge, adjacent to the Queenscliff Boat Ramp		
Queenscliff	A set-aside area in the Queenscliff area within Queenscliff Creek, to the east of the Main Road bridg and between Rabbit Island and the southern section of Swan Island at the end of Yacht Club Road		
Swan Bay	A small set-aside area within Swan Bay surrounded by Port Phillip Heads Marine National Park, on the western end of the channel adjacent to the foreshore, surrounding the Swan Bay Jetty		
Edwards Point	A set-aside area at Edwards Point on the Bellarine Peninsula within Port Phillip Bay adjacent to the foreshore, approximately between a line at Bluff Road and at Beach Road, and approximately 280 metres offshore		
St Leonards Harbour	A small set-aside area at St Leonards on the Bellarine Peninsula within St Leonards Harbour, entirely adjacent and protect by the wharf		
St Leonards North	A set-aside area north of St Leonards on the Bellarine Peninsula within Port Phillip Bay and adjacent to the foreshore, north of a line approximately at Second Avenue and north by approximately 380 metres and approximately 260 metres offshore		
Indented Heads	A set-aside area at Indented Heads on the north of the Bellarine Peninsula and adjacent of the foreshore in Prince George Bank within Port Phillip Bay, approximately between a line at Henderson Street and at Calhoun Road, and approximately 200 metres offshore		
Point Richards	A set-aside area at Bellarine on the north of the Bellarine Peninsula and adjacent to the foreshore in Point Richards Bank within Port Phillip Bay, to the north west of Ramblers Road, and approximately 3 metres offshore		
Sands Caravan Park	A small set-aside area in Leopold adjacent to the foreshore in Curlewis Bank within Port Phillip Bay, approximately between Alexander Avenue and Grand Scenic Drive, and approximately 230 metres offshore		
Seabrae	A small set-aside area in Leopold adjacent to the foreshore in Curlewis Bank within Port Phillip Bay, from a line approximately at the end of Clifton Avenue to a line approximately perpendicular to the end of Austin Street, and approximately 230 metres offshore		
Eastern Beach Geelong	A set-aside area in Geelong adjacent to Eastern Beach Recreation Reserve within Corio Bay, approximately between a line from Bellerine Street to Fitzroy Street, and approximately 260 metres offshore		
Western Beach Geelong	A set-aside area in Geelong adjacent to Western Beach within Corio Bay, approximately between a lin from Glenleith Avenue to Gheringhap Street, and approximately 600 metres offshore		
Limeburners Lagoon	A set-aside area in Geelong adjacent to Geelong Grammar School within Limeburners Bay, at the end Foreshore Road, extending almost the breadth of the Bay and approximately 540 metres wide		
Avalon	A set-aside area in Avalon adjacent to Avalon Coastal Reserve and Avalon Foreshore Road within Cor Bay, approximately the length of the housing area and approximately 240 metres offshore		
Quarries	A small set-aside area near Avalon Coastal Reserve and near the quarry area within Port Phillip Bay between Point Wilson and Bates Point		

Werribee South	A set-aside area in Werribee South within the entrance of Werribee River, approximately the breadth of the river and from west of the boat ramp extending west in the river approximately 560 metres
Altona	A set-aside area in Seaholme adjacent to W.G. Cresser Reserve within Port Phillip Bay, in between a line approximately from Garden Grove to Civic Parade and approximately 200 metres offshore
Williamstown	A set-aside area in the north east of Williamstown within Hobsons Bay, approximately south of a line from Yarra Street to the Ferguson Street Pier, and south west from the Port of Melbourne Williamstown channel, excluding the areas of the marina and wharf infrastructure
St Kilda	A set-aside area in St Kilda within the St Kilda Pier and Breakwater, from north of the pier and east o the marina, to a line along Langridge Street, as well as a small area in the south west corner of the marina
Sandringham	A small set-aside area in Sandringham and Hampton within the Sandringham Jetty and Breakwater, t the east of the marina and north west of the foreshore, to a line approximately at Linacre Road
Patterson River	A small set-aside area in Bonbeach and Carrum within Patterson River, opposite the Patterson River launching area encompassing the pile moorings on the northern shore
Daveys Bay	A set-aside area in Mt Eliza adjacent to the foreshore at Daveys Bay within Port Phillip Bay, from a lin approximately at Clyde Court to the south west foreshore wharf area and approximately 360 metres offshore
Mornington	A set-aside area in Mornington within the Mornington harbour, north of the foreshore up to the pier and out to the north east to a line approximately at Tanti Avenue
Mount Martha	A set-aside area in Mt Martha adjacent to the foreshore in Balcombe Bay within Port Phillip Bay, east Balcombe Point to a line approximately at Kilburn Grove, and approximately 200 metres offshore
Safety Beach	A set-aside area in Safety Beach adjacent to the foreshore in Dromana Bay within Port Phillip Bay, south of a line approximately from Martha Place to line approximately at Victoria Street, and approximately 230 metres offshore
McCrae/Dromana	A set-aside area in McCrae and Dromana adjacent to the foreshore within Port Phillip Bay, from a lin approximately at Drury Lane and Anthonys Nose to a line approximately at the western side of Penn Lane, and approximately 470 metres offshore
Rosebud	A set-aside area in Rosebud adjacent to the foreshore within Port Phillip Bay, from a line approximate at Ninth Avenue to a line approximately at Sixth Avenue, and approximately 320 metres offshore
Rosebud West	A set-aside area in Capel Sound adjacent to the foreshore within Port Phillip Bay, approximately from line at Brendel Street to a line east of the Tootgarook boat ramp, and approximately 600 metres offshore
Tootgarook	A set-aside area in Tootgarook adjacent to the foreshore within Port Phillip Bay, from a line west of th Tootgarook boat ramp to a line approximately at Leonard Street, and approximately 600 metres offshore
Rye	A set-aside area in Rye adjacent to the foreshore within Port Phillip Bay, west of the Rye pier approximately 500 metres to approximately White Cliffs Lookout, and approximately 500 metres offshore
Tyrone	A set-aside area adjacent to Tyrone Foreshore in Rye within Port Phillip Bay, west of approximately White Cliffs Lookout to east of the Tyrone boat ramp, and approximately 440 metres offshore
Tyrone West	A set-aside area adjacent to Tyrone Foreshore in Rye and Blairgowrie within Port Phillip Bay, west or the Tyrone boat ramp to a line approximately at St Johns Wood Road, and approximately 380 metre offshore

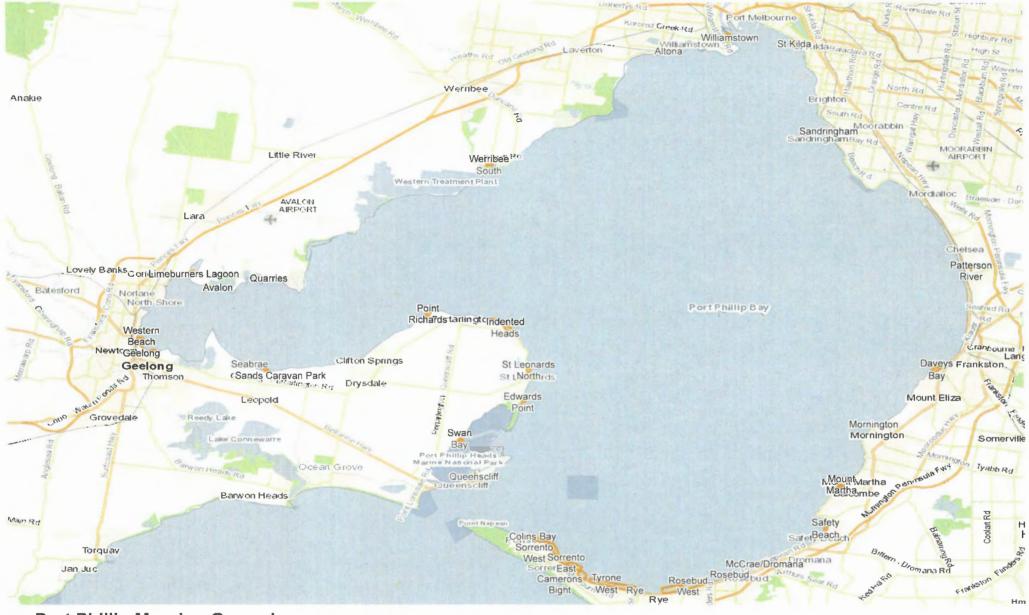
Blairgowrie	A set-aside area in Blairgowrie adjacent to the foreshore within Port Phillip Bay, west of a line approximately at St Johns Wood Road to a line adjacent east of the Blairgowrie marina, and approximately 350 metres offshore
Camerons Bight	A set-aside area in Blairgowrie and Sorrento adjacent to the foreshore in Cameron's Bight within Port Phillip Bay, west and south of the Blairgowrie marina to a line approximately at Camerons Close, and approximately 560 metres offshore
Sullivans Bay	A set-aside area in Sorrento mostly adjacent to the foreshore in Sullivan Bay within Port Phillip Bay, west of the Collins Settlement site area to a line approximately at Links Road, and approximately 450 metres offshore
Erlandsen East	A set-aside area in Sorrento mostly adjacent to the foreshore within Port Phillip Bay, west of a line approximately at Links Road to a line approximately at Salonika Street, and approximately 380 metre offshore
Sorrento East	A set-aside area in Sorrento adjacent to the foreshore within Port Phillip Bay, west of a line approximately from Salonika Street to a line approximately at Ocean Beach Road, and approximately 360 metres offshore
Sorrento West	A set-aside area in Sorrento adjacent to the foreshore within Port Phillip Bay, from a line approximate at the Sorrento boat ramp, to a line approximately at Point King, and approximately 250 metres offshore
Colins Bay	A set-aside area in Portsea adjacent to the foreshore within Port Phillip Bay, west of a line approximately at Point King to a line approximately at Franklin Road, and approximately 300 metres offshore
Portsea East	A set-aside area in Portsea adjacent to the foreshore in Weeroona Bay within Port Phillip Bay, west o line approximately at Point Franklin to a line east of Portsea pier, and approximately 200 metres offshore
Portsea West	A set-aside area in Portsea in Weeroona Bay within Port Phillip Bay, west of a line at Portsea pier to a line approximately at Cove Avenue and the eastern end of Point Nepean National Park, and approximately 230 metres offshore

Mooring Ground Name	Area of Mooring Ground Set-Aside			
Flinders South	A set-aside area in Flinders adjacent to the foreshore in Kennon Cove within Western Port, from a lir south of the Flinders wharf to a point approximately 670 metres inward from the West Head, and approximately 370 metres offshore			
Flinders North	A set-aside area in Flinders adjacent to the foreshore in Kennon Cove within Western Port, from a line north of the Flinders wharf to a line approximately at Cove Lane, and approximately 370 metres offshore			
Point Leo	A set-aside area in Point Leo adjacent to the Point Leo beach foreshore within Western Port, north o Raws Reserve to a line approximately at East Creek, and approximately 350 metres offshore			
Balnarring	A set-aside area in Balnarring Beach adjacent to the foreshore within Western Port, from a point approximately at Cliff Road, to a line approximately past the eastern end of the Balnarring Beach Caravan Park, and approximately 240 metres offshore			
Lord Somers	A small set-aside area in Somers within Western Port, directly south and adjacent of the Lord Somer Camp and Lord Somers Road, and approximately 130 metres offshore			
Somers	A set-aside area in Somers adjacent to Somers Beach Foreshore Reserve within Western Port, from line approximately at Gregory Avenue to a line approximately at South Beach Road, and approximate 200 metres offshore			
Stony Point	A small set-aside area near Stony Point within Western Port, to the south east of the Stony Point Fer Terminal and north east of the Stony Point Boat Ramp, approximately 100 metres from the Stony Po Jetty			
Submarine	A small set-aside area near Crib Point within Western Port, directly north of the Crib Point jetty approximately 670 metres, with a perimeter around the HMAS Otama Submarine			
Hastings Humbug	A small set-aside area east of Hastings and north of Sandstone Island in Hastings Bight within Weste Port, approximately 700 metres east of Western Port marina and within the channel			
Hastings	A set-aside area in Hastings and adjacent to the foreshore and Fred Smith Reserve in Hastings Bigh within Western Port, from a line approximately at Hastings Jetty to a line approximately at Cool Stor Road, and approximately 760 metres east offshore			
Watsons Inlet	A small set-aside area between Sommerville and Quail Island in Watson Inlet within Western Port, directly east of Yarringa Boat Harbour approximately 1300 metres and west of the Yarringa channe and directly adjacent south of Yaringa Marine National Park			
Warneet	A set-aside area adjacent to Cannons Creek and Warneet within Rutherford Creek, from a line approximately at Hardy Avenue in Cannons Creek and running south approximately 3.5 kilometres a the breadth of the creek			
Tooradin	A set-aside area adjacent to Tooradin within Sawtells Creek, from a line south of the South Gippslar Highway bridge to a line approximately at Tooradin Boat Ramp and the breadth of the creek			
Lang Lang	A set-aside area in Jam Jerrup adjacent to the foreshore within Western Port, from a line approximately at Jetty Road to a line approximately 1 kilometre north of Jam Jerrup Point, and approximately 260 metres offshore			
Corinella	A set-aside area in Corinella and Tenby Point adjacent to the foreshore within Western Port, from a l approximately at Corinella Boat Ramp, to a line approximately at Bayview Avenue, and approximate 300 to 700 metres offshore			

Elizabeth Island	A small set-aside area adjacent to the south-east corner of Elizabeth Island within Western Port,
	adjacent to the jetty at the end of Jetty Track
Peck Point	A small set-aside area off the south of French Island within Western Port, to the east of Peck Point and
	The Centre Way, and to the west of Long Point
Tortoise Head	A set-aside area off the south of French Island within Western Port, to the east of Tortoise Head and
	west of Peck Point, within the northern channel adjacent to the foreshore, and south east of The
	Anchorage outside Tankerton, and approximately 900 metres in length
Tankerton	A small set-aside area off the west of French Island within Western Port, immediately north west of th
	Tankerton Jetty, and north of the channel into the jetty
Cleeland Bight/Cape	A set-aside area in Cape Woolamai on Phillip Island adjacent to the foreshore in Cleeland Bight withir
Woolamai	Western Port, from a line approximately at Broadbeach Road to a line approximately at Maroubra
	Drive, and approximately 250 metres offshore
Newhaven	A set-aside area in Newhaven on Phillip Island adjacent to the foreshore within Western Port, from a
	line at the Phillip Island Bridge to a line approximately at the northern end of Boys Home Road and
	approximately 250 to 600 metres offshore, but excluding the waters of Newhaven Marina
Rhyll	A set-aside area in Rhyll on Phillip Island adjacent to the foreshore in Reid Bight within Western Port,
	from a line approximately at Reid Street to a line north of Long Point approximately 700 metres, and
	approximately 750 metres offshore
Cowes East	A set-aside area in Cowes on Phillip Island mostly adjacent to the foreshore within Western Port, from
	a line east of the Cowes Jetty to a line approximately 400 metres east of the end of Silverleaves
	Avenue, and approximately 400 metres offshore
Cowes West	A set-aside area in Cowes on Phillip Island adjacent to the foreshore within Western Port, from a line
	west of the Cowes Jetty to Mchaffie Point near Grossard Point Road, and approximately 350 metres

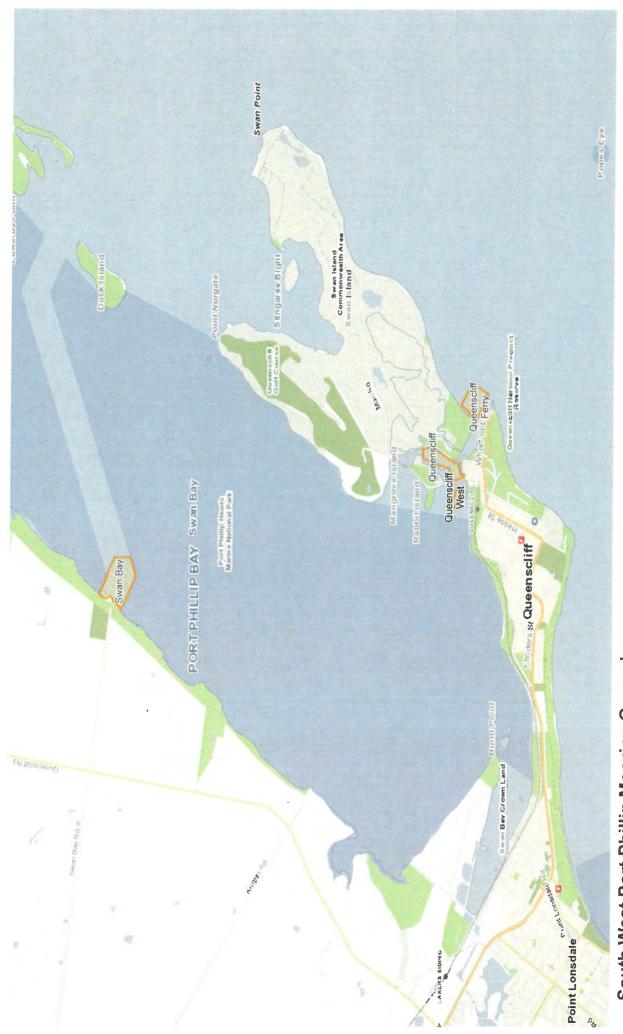
Mooring Grounds

- Local Port of Port Phillip



Port Phillip Mooring Grounds

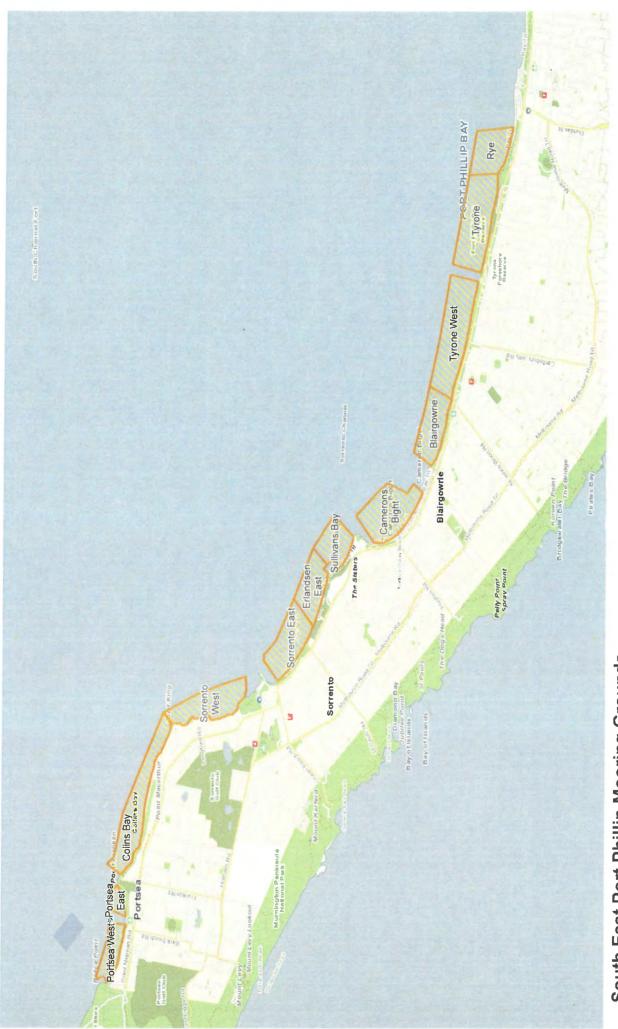
10/01/2019 Coordinate System: GCS WGS 1984 Datum: WGS 1984



South West Port Phillip Mooring Grounds

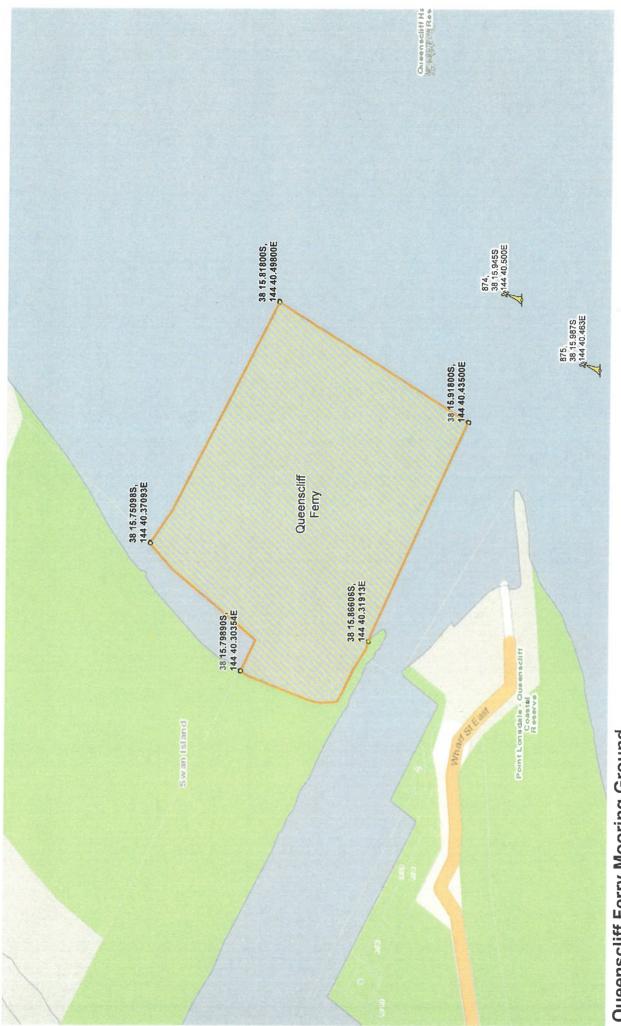
10/01/2019 Coordinate System: GCS WGS 1984 Datum: WGS 1984





South East Port Phillip Mooring Grounds

10/11/2019 Coordinale System. GCS WGS 1984 Datum WGS 1984 RATES AND RATES



Queenscliff Ferry Mooring Ground

07/01/2019 Coordinate System: GCS WGS 1984 Datum: WGS 1984

-Mar



Queenscliff Ferry Mooring Ground

07/01/2019 Coordinate Svistem GCS WGS 1984 Datum: WGS 1984





Queenscliff West Mooring Ground

Coordinate System: GCS WGS 1984 Datum. WGS 1984 07/01/2019

M-LORIA Parks water and more

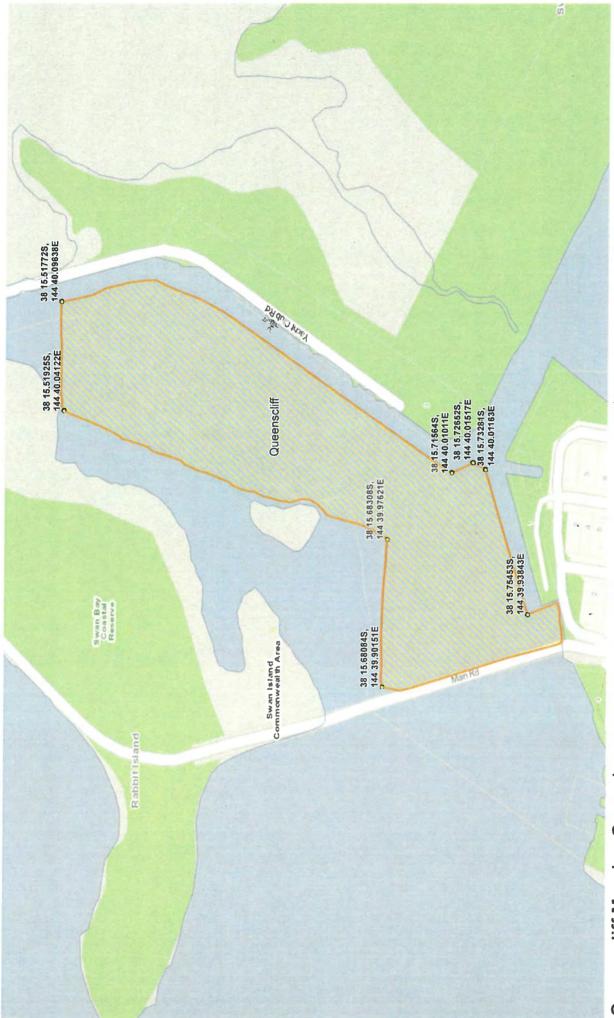
(2



Queenscliff West Mooring Ground

07/01/2019 Coordinate System: GCS WGS 1984 Datum: WGS 1984





Queenscliff Mooring Ground

07/01/2019 Coordinate System: GCS WGS 1984 Datim: WGS 1954

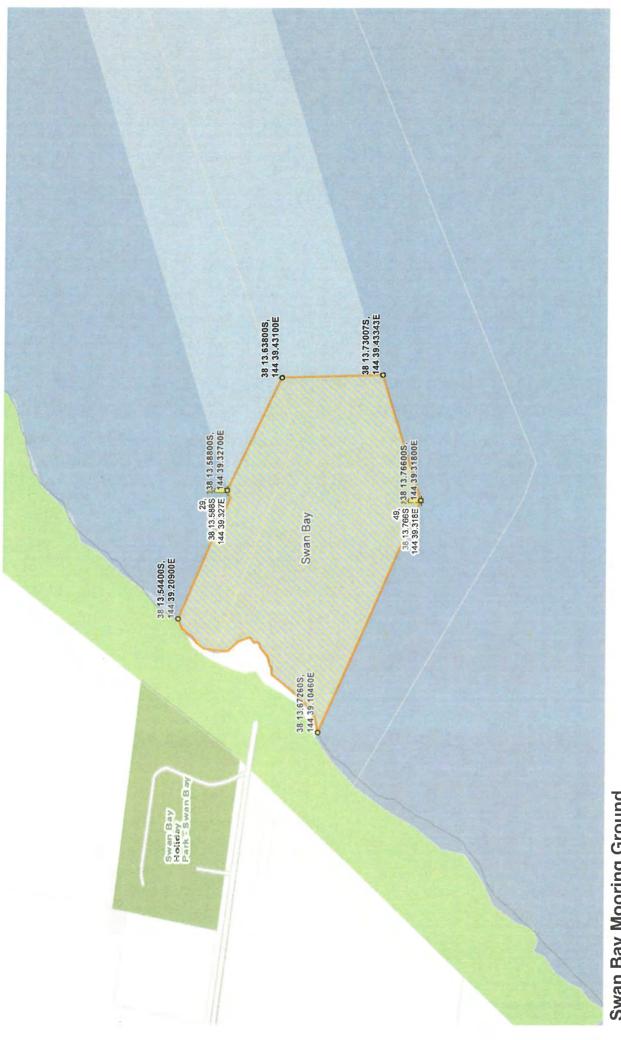




Queenscliff Mooring Ground

07/01/2019 Coordinate System: GCS WGS 1984 Datum: WGS 1984





Swan Bay Mooring Ground

Coordinate System: GCS WGS 1984 Datum, WGS 1984 07/01/2019





Swan Bay Mooring Ground

07/01/2019 Coordinate System: GCS WGS 1984 Datum: WGS 1984





Edwards Point Mooring Ground

07/01/2019 Coordinate System: GCS WGS 1984 Datum WGS 1984









St Leonards Harbour Mooring Ground

07/01/2019 Coordinate System: GCS WGS 1984 Datum: WGS 1984

(2

TORIA

Parks water and



St Leonards Harbour Mooring Ground

07/01/2019 Coordinate System: GCS WGS 1984 Datem: WGS 1984 23 of 149

(2

TORIN

Parks were when read



St Leonards North Mooring Ground

Coordinate System: GCS WGS 1984 Datum: WGS 1984 07/01/2019



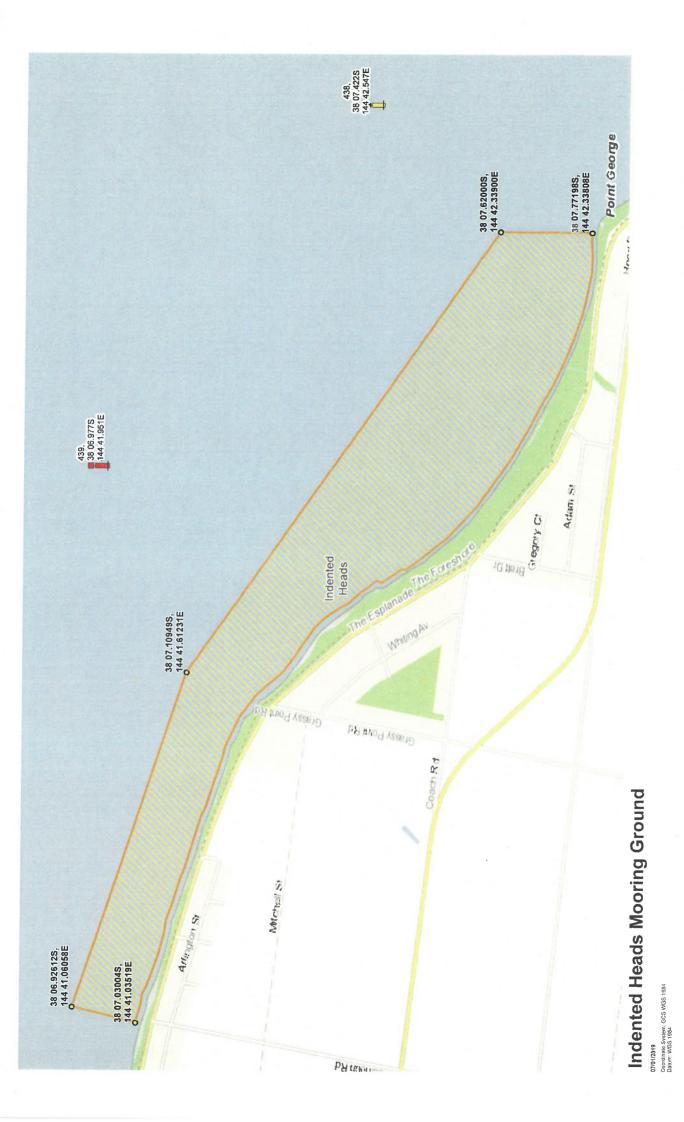
r.,k



St Leonards North Mooring Ground

07/01/2019 Coordinate Svstem: GCS WGS 1984 Datum WGS 1984





26 of 149



Indented Heads Mooring Ground

07/01/2019 Coordinate System, GCS WGS 1984 Datum WGS 1984





uruuruure Coordinate System: GCS WGS 1984 Datum: WGS 1984

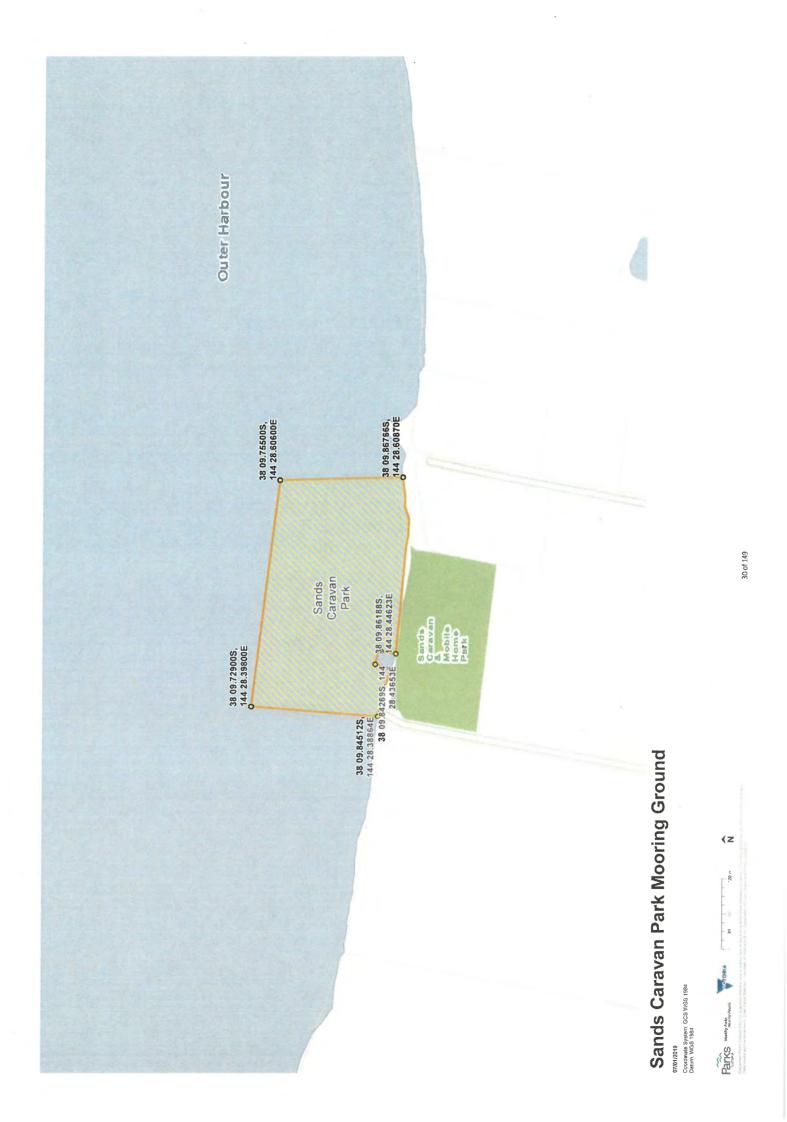
(2



Point Richards Mooring Ground

07/01/2019 Coordinata System, GCS WGS 1984 Datum: WGS 1984







Sands Caravan Park Mooring Ground

07/01/2019 Coordinate System: GCS WGS 1984 Datum: WGS 1984





-TOTORIA Parks ' month failte requi

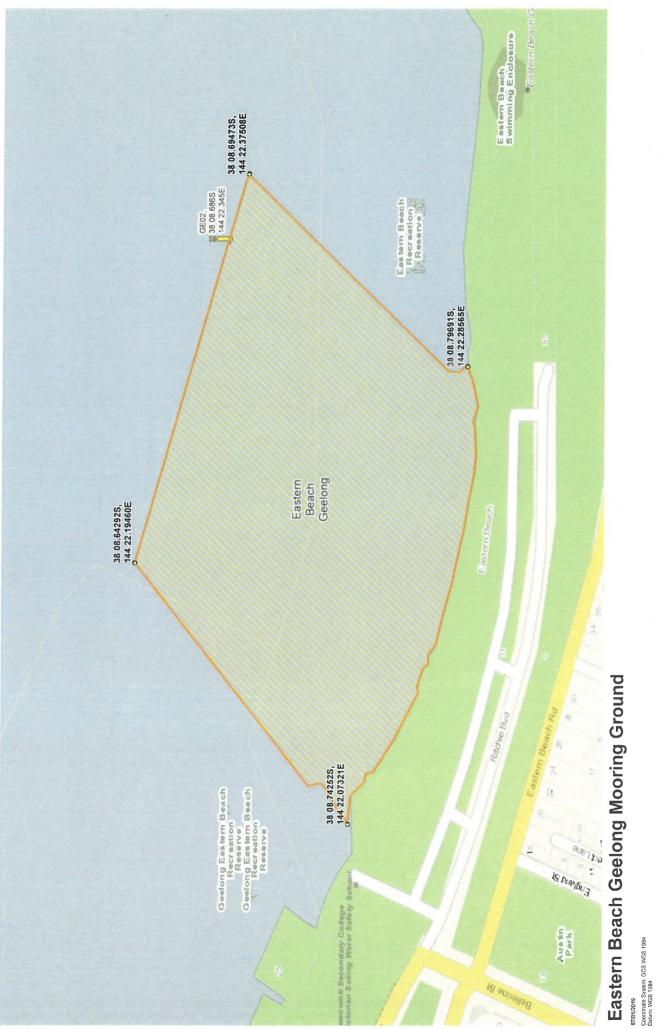
(z



Seabrae Mooring Ground

07/01/2019 Coordinate System: GCS WGS 1984 Datum: WGS 1884





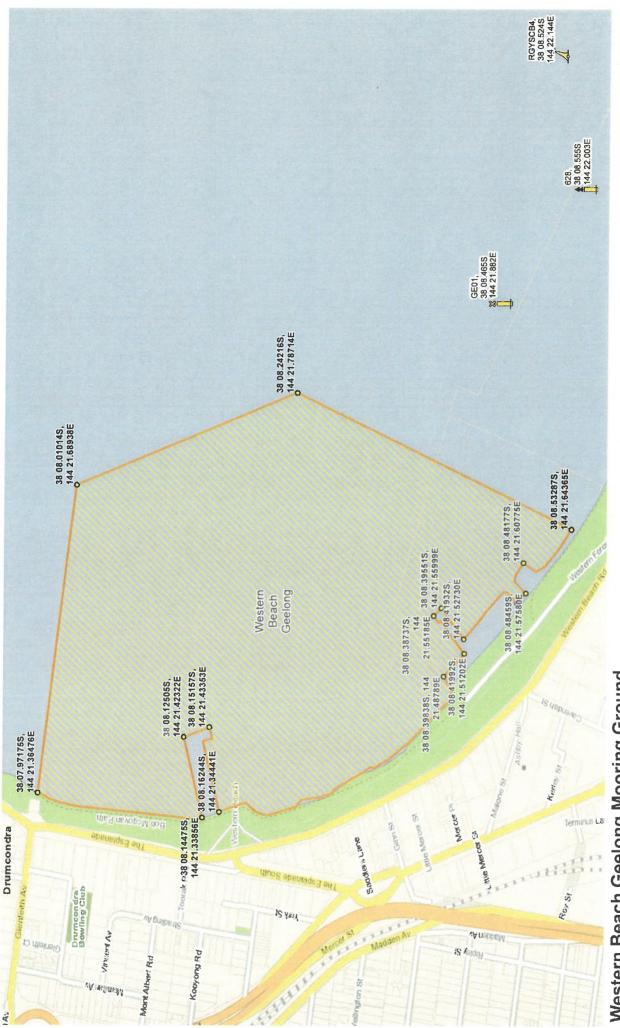
(z 1 30 VIBOLIA Parks we show



Eastern Beach Geelong Mooring Ground

07/01/2019 Caaramale System: GCS WGS 1984 Datum: WGS 1984

(z Parks weeks where the second s

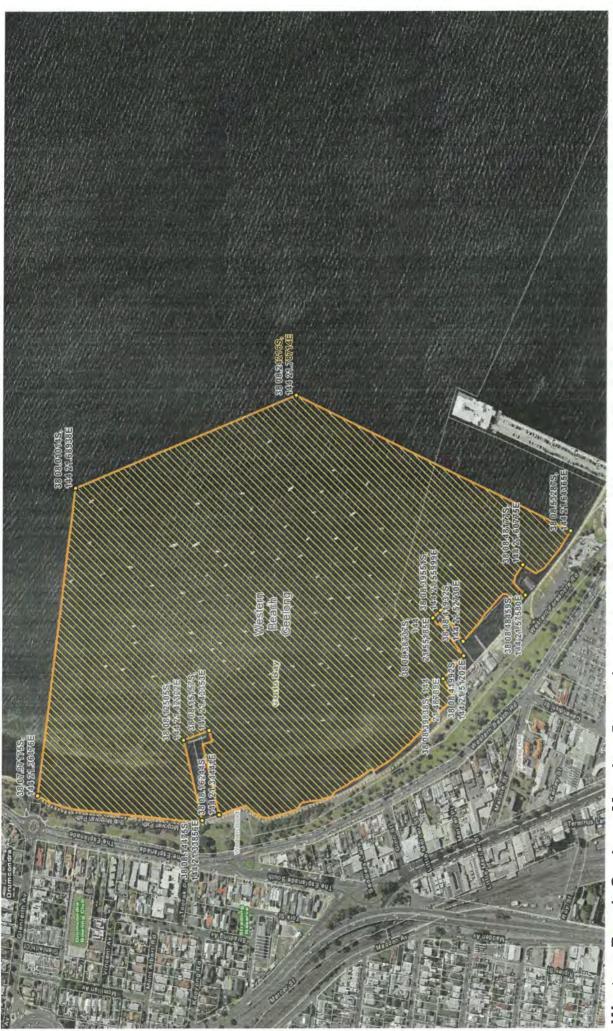


Western Beach Geelong Mooring Ground

Coordinate System: GCS WGS 1984 Datum: WGS 1984 07/01/2019

140 3t 2h A TORIA Parks week terms and

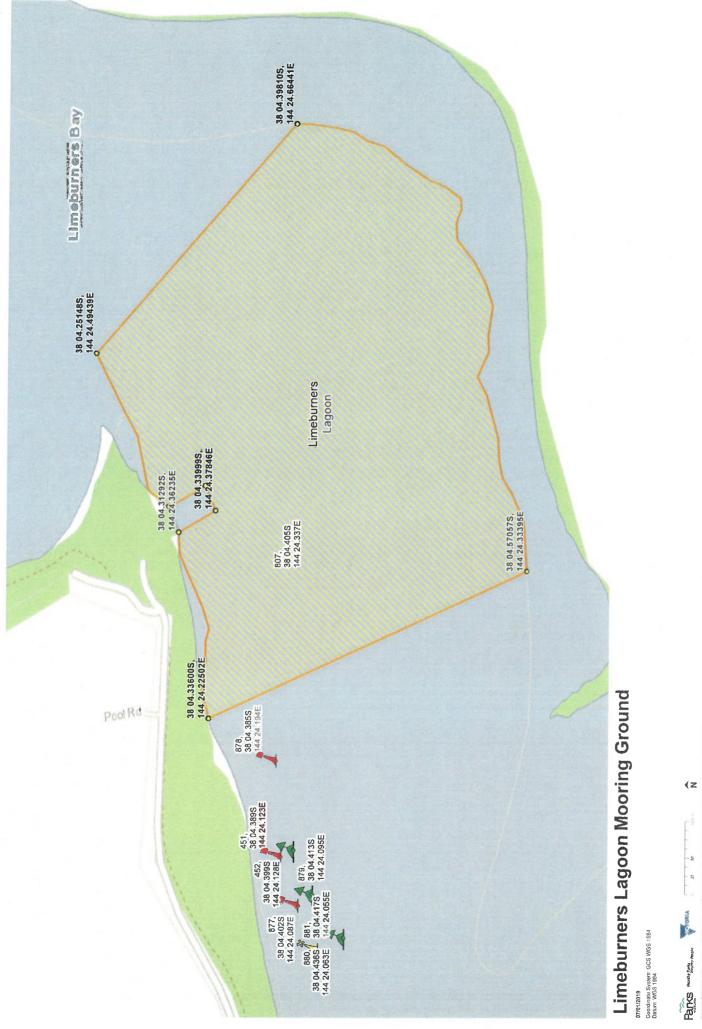
(Z



Western Beach Geelong Mooring Ground

07/01/2019 Coordinate Svstem: GCS WGS 1984 Datum: WGS 1984

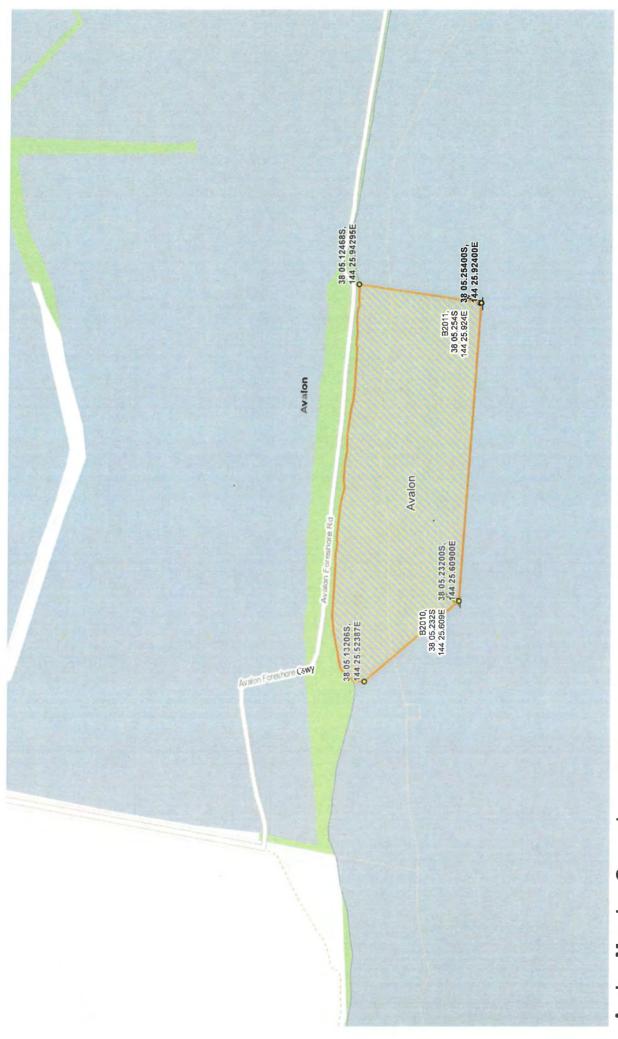






Limeburners Lagoon Mooring Ground

07/01/2019 Coordinale System: GCS WGS 1984 Datum: WGS 1984



Avalon Mooring Ground

07/01/2019 Coordinate System: GCS WGS 1984 Datum. WGS 1984

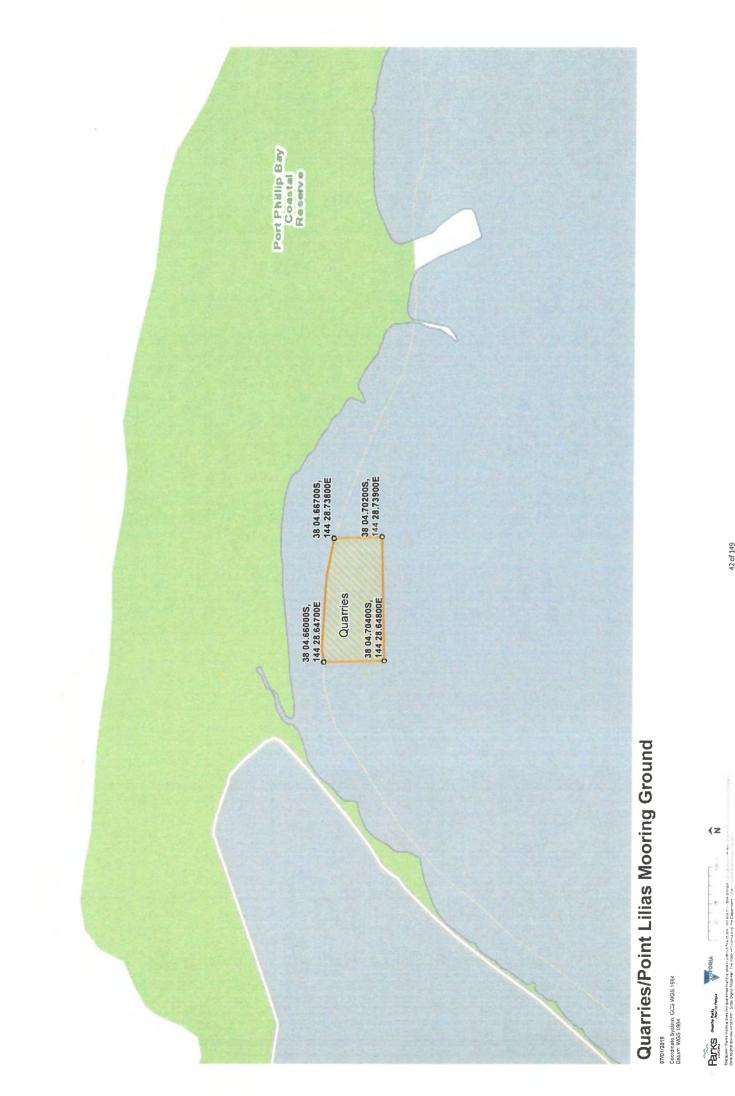




Avalon Mooring Ground

07/01/2019 Coordinate System: GCS WGS 1984 Datum WGS 1984







Quarries/Point Lilias Mooring Ground

07/01/2019 Coordinate System: GCS WGS 1984 Datum: WGS 1984





Werribee South Mooring Ground

07/01/2019 Coordinate System: GCS WGS 1984 Datum: WGS 1984



1,00



Werribee South Mooring Ground

07/01/2019 Coordinate System: GCS WGS 1984 Datum: WGS 1984





Altona Mooring Ground

07/01/2019 Coordinate System, GCS WGS 1984 Datum: WGS 1984



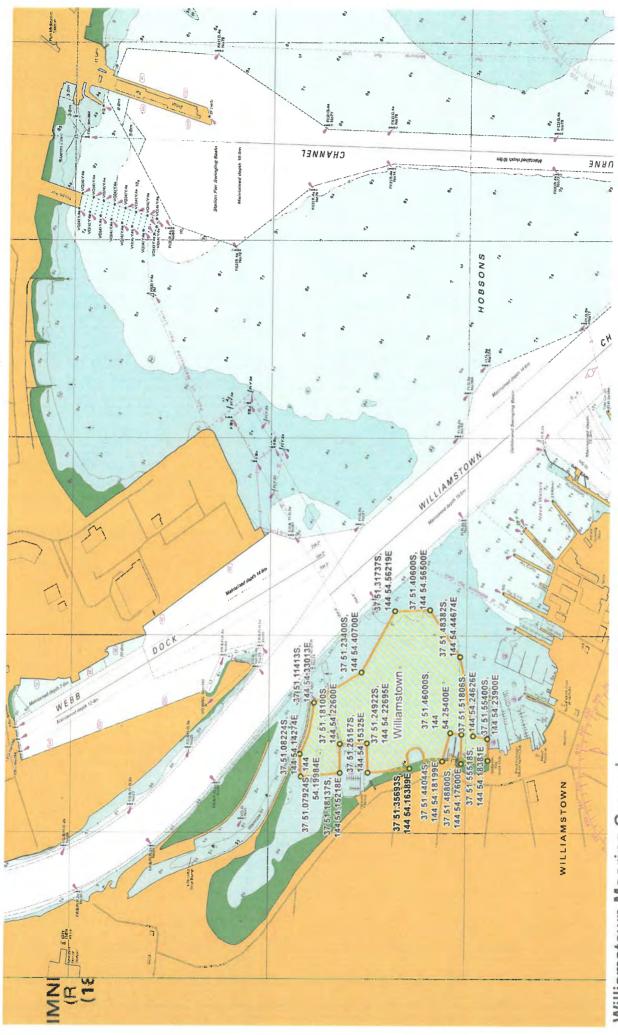


Altona Mooring Ground

07/01/2019 Coordinate System, GCS WGS 1984 Datum: WGS 1984



{ Z



Williamstown Mooring Ground

Coordinate System: GCS WGS 1984 Datum: WGS 1984






Williamstown Mooring Ground

07/01/2019 Coordinate System: GCS WGS 1984 Datum: WGS 1984

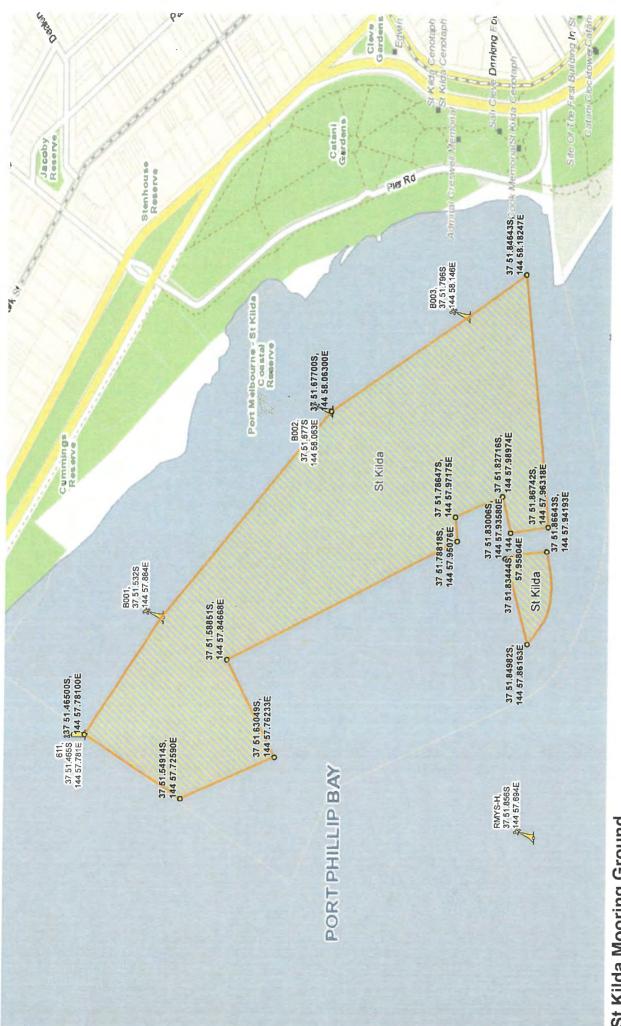
(Z



Williamstown Mooring Ground

07/01/2019 Coordinate System: GCS WGS 1984 Datum: WGS 1984





St Kilda Mooring Ground

Coordinate System: GCS WGS 1984 Datum, WGS 1984 07/01/2019



d Llo



St Kilda Mooring Ground

07/01/2019 Coordinate System: GCS WGS 1984 Datum: WGS 1984





Coordinate System: GCS WGS 1984 Datum: WGS 1984 07/01/2019

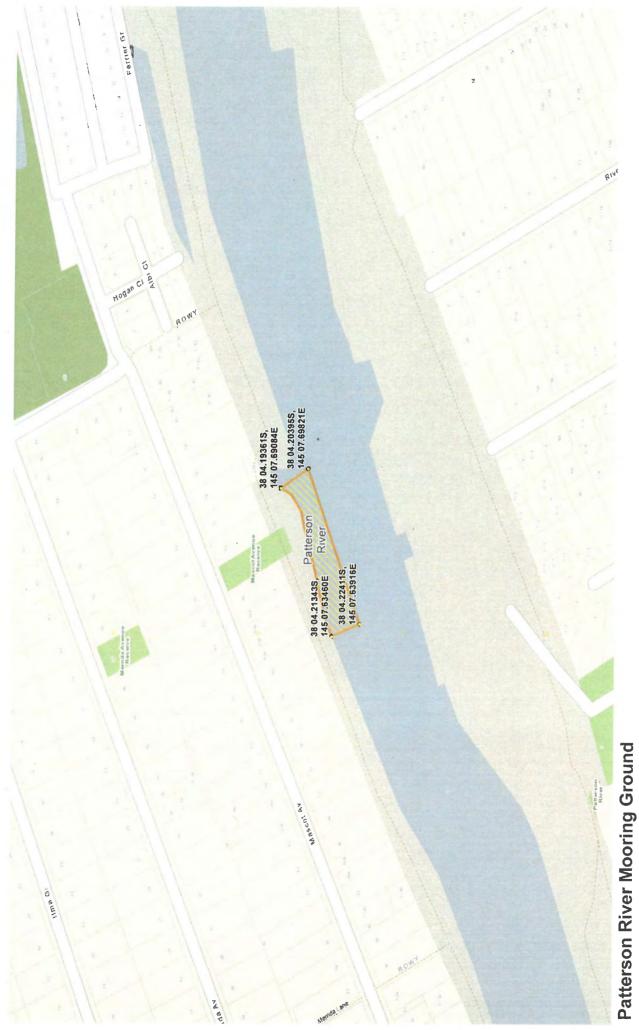




Sandringham Mooring Ground

07/01/2019 Coordinate System: GCS WGS 1984 Datum: WGS 1984





Coordinate System: GCS WGS 1994 Datum: WGS 1984 07/01/2019





Patterson River Mooring Ground

07/01/2019 Coordinate System: GCS WGS 1984 Datum: WGS 1984





Coordinate System: GCS WGS 1984 Datum WGS 1984





Daveys Bay Mooring Ground Montana Constitutes Constitutes Mann WOS 184





Ccordinate System: GCS WGS 1984 Datum: WGS 1984 07/01/2019



Studle 50



Mornington Mooring Ground

07/01/2019 Coordinate System: GCS WGS 1984 Datum: WGS 1884

(Z Alfonia Parties Institute Land



Mount Martha Mooring Ground

Coordinate System: GCS WGS 1984 Datum: WGS 1984 07/01/2019

(z 100 Desils mer Place Nictione dows not quartime that this data is webbye. Assets any interverse for South and theres Desils souths Revealed theres State Quart Machines for South and Contractions and the second VIBOL Parks ware water must



Mount Martha Mooring Ground

07/01/2019 Coordinate System: GCS WGS 1984 Datum: WGS 1984





10/01/2019

Coordinate System: GCS WGS 1984 Datum: WGS 1984

{z 5 - 4 all Autor RAME MARK FOR AND AND A TO RAME AND AND A TO RAME AND A TO



Safety Beach Mooring Ground

10/01/2019 Coordinate System: GCS WGS 1984 Datum WGS 1984





Coordinate System: GCS WGS 1984 Datum. WGS 1984 09/01/2019

MOTORIA Parks Multi Party Party

(Z



McCrae/Dromana Mooring Ground

09/01/2019 Coordinate System: GCS WGS 1984 Datum: WGS 1984






Coordinate System: GCS WGS 1984 Datum: WGS 1984 67 of 149

(2

TOTORIA

Parks main pain main



.

Rosebud Mooring Ground

09/01/2019 Coordinate System: GCS WGS 1984 Datum: WGS 1984




(z



09/01/2019

Coordinate System: GCS WGS 1984 Datum WGS 1984

₹Z Disclarment in strat Michon divertion in the final mic april is annual. I with the land and the and an and an a Desise source and michodynamics. State mich association and the State michody and the Library and the Library a AIRONA Parks manty rate rest.



Rosebud West Mooring Ground

Coordinate System: GCS WGS 1984 Datum: WGS 1984 09/01/2019





Mark Tank Annual A

(z



Tootgarook Mooring Ground

09/01/2019 Coordinate System: GCS WGS 1984 Datum: WGS 1984

(z 5 Reference of the second second



73 of 149

r udt Disclamer Parks versional den kind parkmaa tayt teis data is winduit fan in alv kind sold den nore in taerd s Date source acadowantwinantii Stata DiptA Mapbaki. The Statin of versing and on Steadminer of Linear An 04 52 0



Rye Mooring Ground

09/01/2019 Coordinate System: GCS WGS 1984 Datum: WGS 1984

(2 VIGTORIA Parks ween man menter




09/01/2019

Coordinate System: GCS WGS 1984 Datum: WGS 1984

- 2 ACTORIA Parks Mater Park

(z



Tyrone Mooring Ground


09/01/2019 Coordinate System: GCS WGS 1984 Datirm: WGS 1964



09/01/2019

Coordinate System: GCS WGS 1984 Datum: WGS 1984

<z 0 37.5 VINORIA Parks water mailty maps




Tyrone West Mooring Ground

09/01/2019 Coordinate System: GCS WGS 1984 Datum: WGS 1984





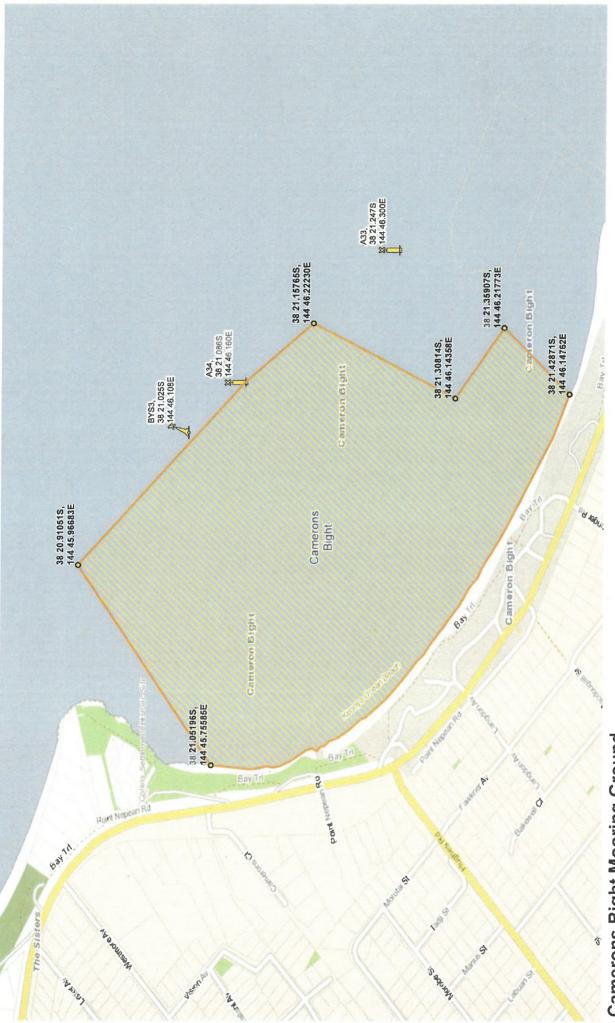
uaroni.ku:s Coordinate System: GCS WGS 1984 Datim: WGS 1984



Blairgowrie Mooring Ground

09/01/2019 Coordinate System: GCS WGS 1984 Datum: WGS 1984





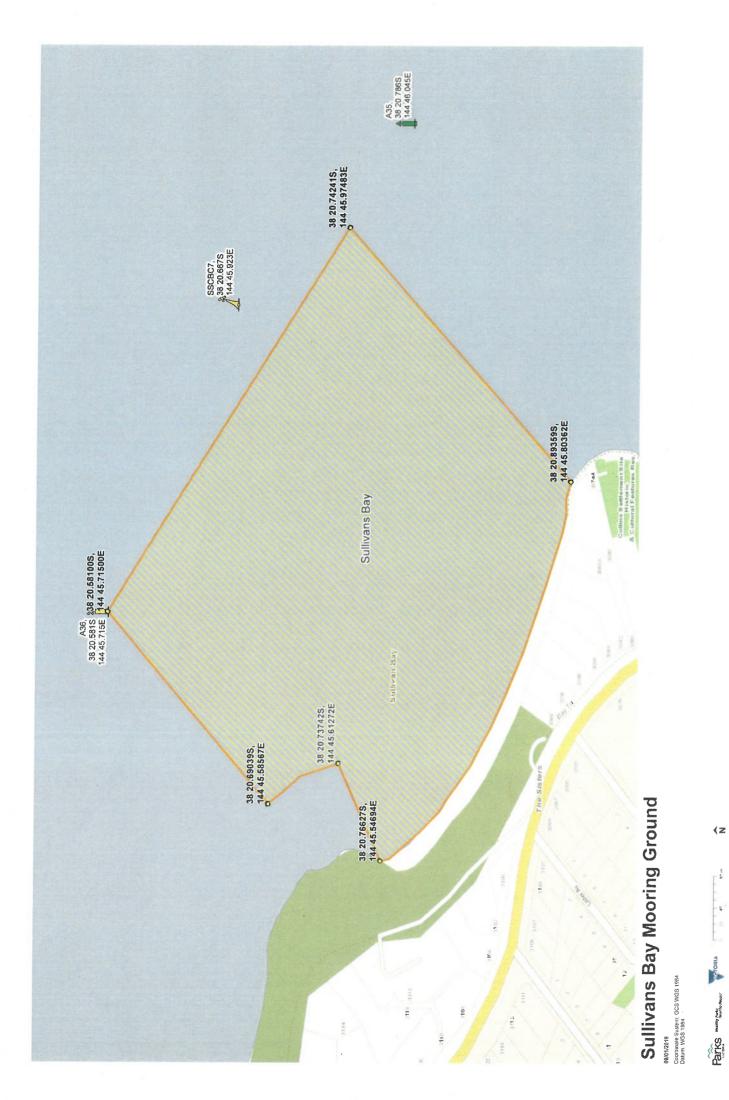
Camerons Bight Mooring Ground

09/01/2019 Coordinale System: GCS WGS 1984 Datum: WGS 1984



Camerons Bight Mooring Ground

09/01/2019 Coordinate System: GCS WGS 1984 Datim: WGS 1984 Martin Ma

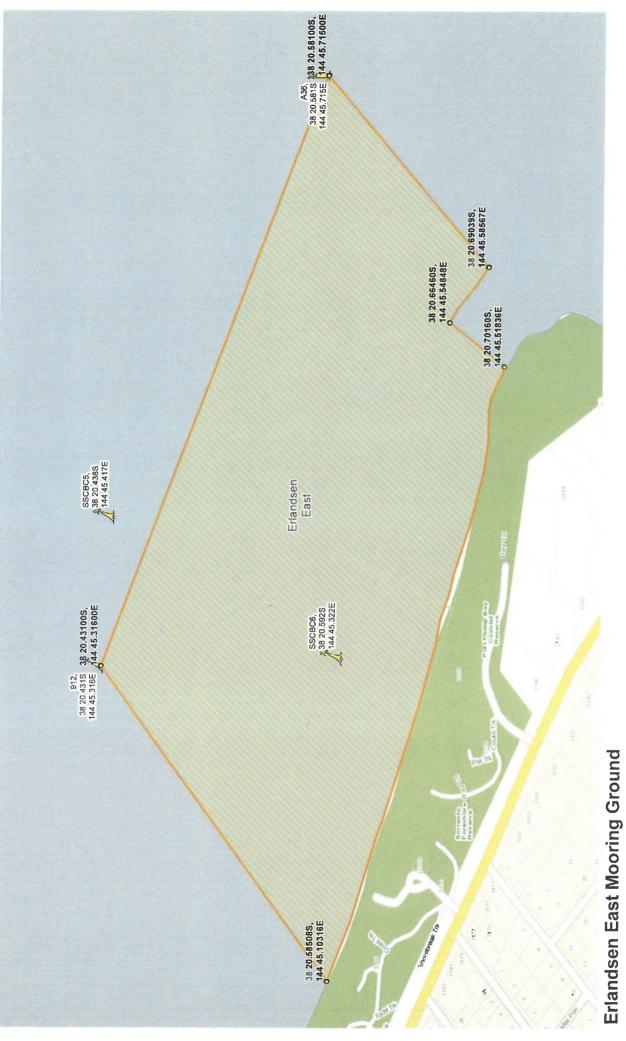




Sullivans Bay Mooring Ground

09/01/2019 Coordinate System: GCS WGS 1984 Datum: WGS 1984





09/01/2019

Coordinate System: GCS WGS 1984 Datum. WGS 1984

(2 Mark Radio Passa Mark Radio P



Erlandsen East Mooring Ground

09/01/2019 Ccordinate System: GCS WGS 1984 Datum⁻ WGS 1984





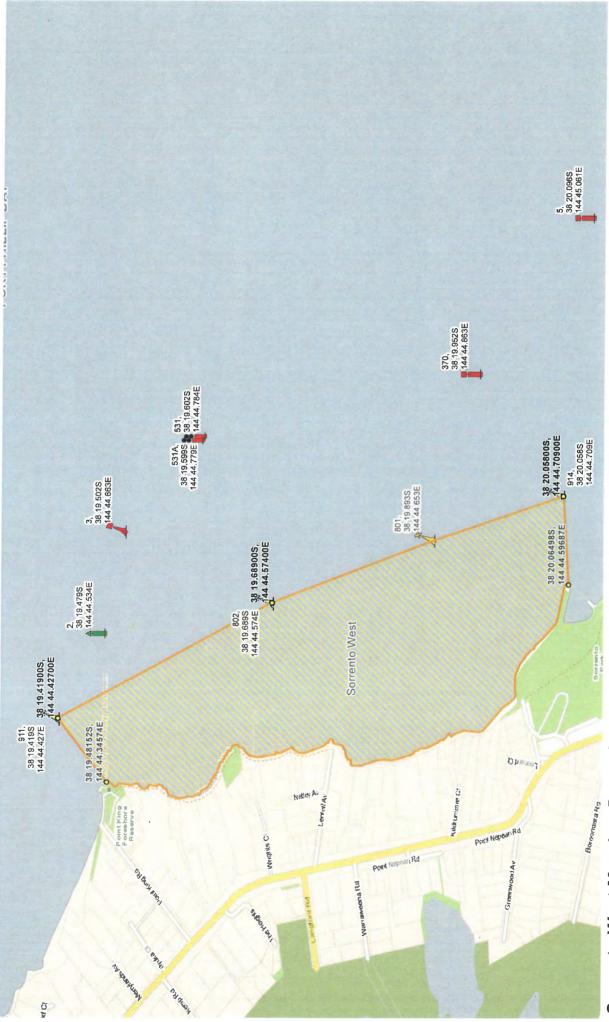




Sorrento East Mooring Ground

09/01/2019 Coordinate System: GCS WGS 1984 Datum: WGS 1984






Sorrento West Mooring Ground

09/01/2019 Coordinate System: GCS WGS 1984 Datum: WGS 1984





Sorrento West Mooring Ground

09/01/2019 Coordinate System: GCS WGS 1984 Datum: WGS 1984





Coordinate System: GCS WGS 1984 Datum: WGS 1984 09/01/2019

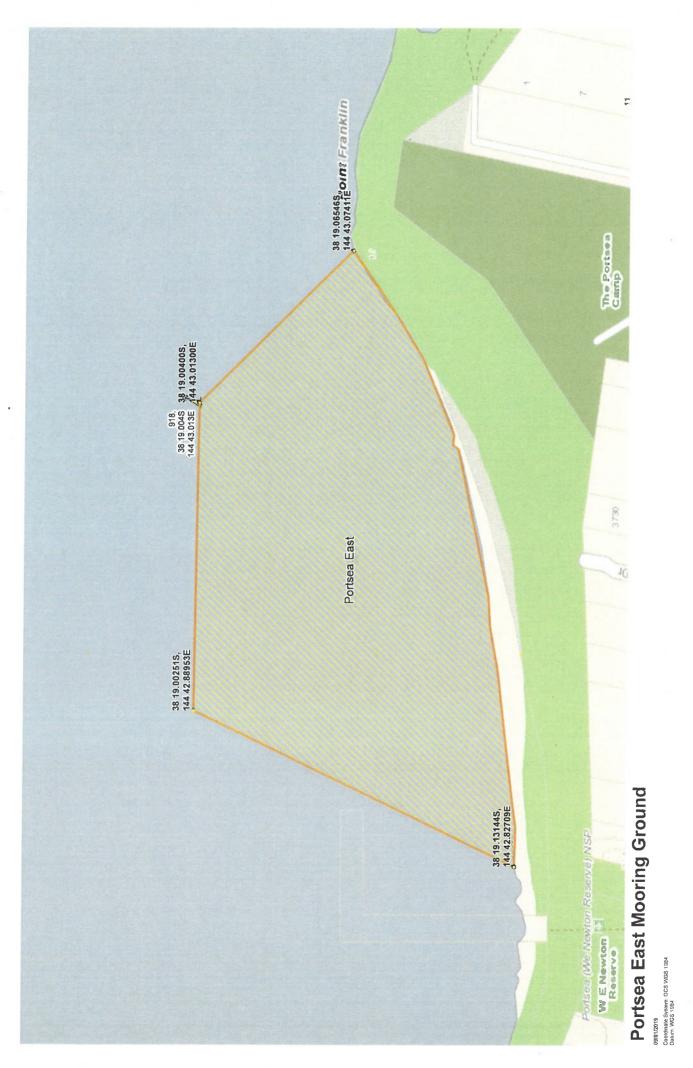
(2 45 A Contract of the second secon



Colins Bay Mooring Ground

09/01/2019 Coordinate System: GCS WGS 1984 Datum. WGS 1984

(z 8 Particle Reality Reality Reality Pressor



93 of 149

· ·····



Portsea East Mooring Ground

09/01/2019 Coordinate System: GCS WGS 1984 Datum: WGS 1984





Coordinate System: GCS WGS 1984 Datum: WGS 1984 A contract of the second secon

e Luis

<z



Portsea West Mooring Ground

09/01/2019 Coordinate System: GCS WGS 1984 Datum WGS 1984



End of Mooring Grounds for the Local Port of Port Phillip